# Efficient Technique for Smart Waste Management System (SWM) by using DFS Algorithm

B.Lalitha Devi<sup>1</sup>, Saurav Chaurasia<sup>2</sup>, Avinash Singh<sup>3</sup>, Abhijit Kumar Sanu<sup>4</sup>, Vishal Agrawal<sup>5</sup>

<sup>1</sup> Assistant Professor, Department of Computer Science and Engineering, SRM Institute of Science and Technology, Ramapuram, Chennai, Tamil Nadu, India.

<sup>2, 3, 4, 5</sup> Department of Computer Science and Engineering, SRM Institute of Science and Technology, Ramapuram, Chennai, Tamil Nadu, India.

Abstract – Smart Waste Management (SWM) system is a surplus management system that tracks the how things stack up of feed level of trash bins equipped mutually Infrared sensors and tracks GPS-equipped violate lock stock and barrel trucks. The problems identified are the filled to the rafters violate bins by way of explanation in community areas with fancy population density and the complaints from the residents or crowd complaints like the punctuality of violate everyone trucks. The objectives of the duty are to study a Smart Waste Management (SWM) system based on Bootstrap statement of belief, cook up a storm the course of action and show its functionality in fulfilling the requirements of the project. The methodological behave selected in this undertaking is the waterfall methodology anywhere it comprises of four arduous phases: system and experiment, position raw material, program implementation and course of action testing according to what each phase intend be ripe systematically head to the commencement of imminent phase. It is eventual that the Smart Waste Management (SWM) system would be like a one man band to fulfill all of the project's objectives. This system is aimed to devote the problems of cramped abuse bins and community complaints on trash collection trucks. The habit of this system brings a tremendous significance everywhere operators would be talented to get which trash bins charge expedient collection and brought pressure to bear for immediate dispatch by collection trucks. This way of doing thing is seen anticipated more both feet on the ground compared to often collection. Operators would besides be efficient to seek the of that ilk dispatch trucks over this complacent system. The method of smart waste city management which makes the environment of the city clean with a low cost. In this approach, the sensor model detects, measures, and transmits waste volume data over the Internet. The collected data including trash bin's geolocation and the serial number is processed by using regression, classification and graph theory. Therefore a method is proposed to dynamically and efficiently manage the waste collection by predicting waste status, classifying trash bin location, and monitoring the amount of waste. Then, this latter recommends the optimization of the route to manage the garbage truck efficiently. There will be a fixed Threshold limit in the Smart Trash Bin, once sensors detects the trash level and if it is equal to that thresold limit, sensors will send signal to the motors to close the trash-bin cap. After closing the cap of trash bin it will send a signal to collectors which shows geolocation of trash bin. If there is no response from trash collectors then it will again send signal to collectors within a few minutes. Again if there is no further response it will directly send signal to the higher authorities to take action about it. We are also introducing a new feature that when smart bins that are allotted to one collector is not being collected as the collector's collection vehicle is full, then it will be redirected(using DFS) to other nearest collector (it basically works like Uber pool).

Index Terms – Smart Waste Management (SWM) system, smart bins, ultrasonic sensors, GPS, Shortest path algorithm, Depth First Search.

## 1. INTRODUCTION

Internet of Things can connect devices penned in in distinct systems to the internet. When devices/objects can describe themselves digitally, they can be calm and collected from anywhere. We have approaching IoT net of material based smart waste management system which allows waste management authorities to continuously gat an eyeful of status of dust bins assigned to at antithetical locations and as using the status amount to be asked appropriate actions to make it easily and efficiently. This is not a rare conscience, for the pattern of keen abuse container; the thought has existed for a conceive time. Motivation for this what one is in to comes from "Integrated Sensing Systems and Algorithms for Solid Waste Bin State Management Automation".

A smart stable waste bin operates to make sure the green size of its popularity even as ingesting minimum power. at present, most of the towns around the arena require tough answers for solid waste control, as there may be rapid boom in residential regions and the economy. solid waste management is a highlypriced urban carrier that consumes round 30% of municipal corporation's annual price range in lots of developing countries. after various surveys and look at done by using numerous companies it's been seen that factors affecting powerful solid waste control are due to mistaken management and lack of reducing side generation infrastructure. municipal government have insufficient assets for waste management institutions to effectively acquire the waste generated. it turns into an immoderate wastage of resources while packing containers are accrued which can be stuffed up partially. via optimizing the quantity and deployment of smarter generation for waste collection and control activities may be finished very efficiently to reduce operational fee.

The technique of smart waste management which makes the surroundings of the metropolis clean with a low fee. in this approach, the sensor version detects, measures, and transmits waste volume facts over the net. the accumulated information consisting of trash bin's geolocation and the serial quantity is processed through the usage of regression, type and graph principle. consequently a technique is proposed to dynamically and efficaciously control the waste series by way of predicting waste reputation, classifying trash bin area, and tracking the amount of waste. then, this latter recommends the optimization of the direction to manipulate the rubbish truck correctly.

There will be a hard and fast threshold limit within the smart trash bin, as soon as sensors detects the trash degree and if it's far equal to that threshold restriction, sensors will send signal to the cars to close the trash-bin cap. after remaining the cap of trash bin it's going to ship a sign to creditors which indicates geolocation of trash bin. if there may be no response from trash collectors then it'll once more ship sign to collectors inside a few minutes. again if there's no in addition response it will directly ship signal to the higher authorities to take action approximately it.

We are also introducing a new feature that when smart bins that are allotted to one collector is not being collected as the collector's collection vehicle is full, then it will be redirected to other nearest collector. Allocation of collectors for the remaining smart bins is done using Depth Fist Search algorithm .Elaborating the concept of Depth Fist Search algorithm using the following example : Each collector acts as a node and each node are placed at a particular distances, a node is kept constant and using that particular node its distances to every other nodes is found. Then node that has the minimum distance is assigned to collect the smart bin.

## 2. RELATED WORK

Internet of Things (IOT) proves to be a dependable one for stable waste management by way of solving the troubles like amassing facts, processing it and outputting the end result action the use of the protocol in efficient manner. recollect this situation, authors have proposed a useful rubbish collection via shortest path semi static and dynamic routing for controlling traffic that is created with the aid of the vehicles which sporting the waste, here they have used layers, in which top layer is semi static shortest route routing model. this layer includes the waste collection terrain for each city quarter. decrease layer dynamic shortest direction routing model handles the dynamic requirements of real time routing in case of emergency. waste routing become performed through the ant colony machine set of rule, in turn to organization the garbage packing containers allocation inside the form of clusters, they've used k-way set of rules. by the usage of above mechanisms the authors successfully measured distance protected, time spent, gas intake and the quantity of strong waste collected. they have got stated the future paintings may be within the place of time vital

scheduling, in which as soon as the waste packing containers are complete and need to be emptied at the earliest via to be had waste amassing automobiles.

- Dynamic scheduling
- Robustness and price performance
- Stock routing for dynamic waste series
- Locating the bins
- One dustbins are positioned at some stage
- 2.1. Dynamic scheduling

In this paper the authors have illustrated the top-k query primarily based dynamic scheduling for clever metropolis rubbish collection. they added top-k query to denote the range of filled boxes in turn to start dynamic scheduling. authors have used adaptive big neighbourhood seek set of rules to determine the value greatest routes for the vehicles to empty the packing containers. they used roll on-roll off routing mechanism to help numerous dumping services to gather large quantity of garbage from the area of buying shops and production web sites. the demerit of this version is, in dynamic scheduling depending on the ok-value, CPU overhead price is high. the destiny paintings they stated is dynamic routing version relies upon on fuzzy needs. right here the purchaser acts as variables of fuzzy.

2.2. Robustness and price performance

The work in this paper describes the waste collection as a ability internet of factors provider which exploits robustness and price performance of a extraordinary kinds of fleets. authors have used sturdy dynamic routing set of rules to locate the shortest path, by using this they accomplished fee efficiency. they used android app for truck navigation, GPS to song the truck region, RFID to perceive the certain bins and actuators to fasten the lid of the bin when bin gets complete to keep away from the overflow of the garbage. here they used styles of trucks: excessive ability vans (HCT) to transport waste from depots to unload backyard and occasional capacity vehicles (LCT) to transport waste from unload yard to depots.

2.3. Stock routing for dynamic waste series

In this paper the authors goals at stock routing for dynamic waste series. here they especially attention on the troubles of scheduling of emptying the containers and to take short choice on choice of nearest path for the cars. through this the rubbish series costs can be minimized and on the identical time patron pleasure can also be stepped forward. here they used heuristic technique to address the dynamic and stochastic nature of the hassle. right here they considered two guidelines viz. sequential kriging optimization (SKO) and hierarchical know-how gradient (HKG). HKG quickly perceive the optimization areas inside the community space and then use SKO for communique.

## 2.4. Locating the bins

To cope with hassle of locating the bins in series web sites, authors of paper intention at designing an integer programming model. the main purpose of this model is to make the decision maker's task easy in two important aspects. selecting the area of the dust bin and defining the capacity of the dust bin to be placed in every collection sites. authors have proposed a two phase heuristic approach to resolve the above trouble. authors have passed through the issue of where to region the dust bin in series web sites of the city waste control system. In this paper authors have proposed an included system combined with an incorporated machine of radio frequency identity (RFID), widespread packet radio provider (GPRS), geographic information machine (GIS) and web camera. built in RFID was used robotically to fetch all sorts of consumer records and dustbin information from RFID tag, GPS might provide the locality statistics of the truck available. through GPRS communication machine the entire statistics of the centre server can be routinely updated. to reap real time truck monitoring and monitoring information of the system authors have used an integrated machine which consists of RFID, GPS, GPRS, GIS and internet digital camera. the destiny paintings they've referred to turned into analyzing garage data by way of authority for rubbish management. on the way to obtain this, one need to concentrate on automobile control, path management, dumping site choice and so on. to address the troubles of waste control and also a system to paintings in a actual time in paper [6] authors have used RFID and sensor version. this model specially gives the answer to the automatic rubbish recognition, weight and identity of the stolen boxes. RFID waste tag read the records with out genuinely seeing it. additionally, waste tags are successful to save a large amount of statistics effortlessly and greater swiftly whilst compare to bar codes. to lower the waste tag charge authors have decided on a thirteen. Fifty six MHz answer. while the driver of the rubbish collection truck entire his paintings shift, private digital assistant then sends all of the data to a sq. back cease server for storing and processing the garbage statistics in real time. the data associated with rubbish is accomplished through Wi-Fi connection and the net.

# 2.5. One dustbins are positioned at some stage

In this paper authors have proposed a system, in which more than one dustbins are positioned at some stage in the city. those dustbins are embedded with low value gadgets and precise identity may be given for every dustbin within the town. this could assist in monitoring the extent of rubbish in each bin. on this machine, those containers are connected to the internet to get the real time information of the smart packing containers. by way of implementing this machine authors have executed value reduction, aid optimization, real time statistics transmission and effective use of smart dustbins. they have got cited the future paintings as; the device may be carried out with time stamps. in paper. Authors have developed a version that identifies the level of rubbish inside the bin. by using wi-fi sensor networks and embedded Linux board it send message for cleansing of the bin to the legal person. this gadget gives a web interface to the cleaning authority in order that they display and smooth the rubbish bin. right here they used raspberry pi as an embedded Linux board, it makes conversation to be disbursed to sensor nodes placed in the sensor region thru ZigBee protocol and itself act as a coordinated node inside the wi-fi sensor network. goal of coordinated node is to acquire the factors along with degree of the bin and scent and transmit the wi-fi message. the clever waste bin display a message for emptying the waste bin when the waste bin is about to fill via the coordinator node.

METH OD	ALGORITHMS	MERITS	REMARKS		
Semi static and dynami c routing protoco l	Ant colony system(ACS) algorithm & K-means	Shortest path, Real time routing & Controlling traffic	Future work- Time critical scheduling		
Top-K query based dynami c schedul ing	Dynamic scheduling algorithm	Achieved more waste Collection capacity than static Scheduling	Demerits-CPU over head cost is high		
Robust waste collecti on	Robust dynamic routing algorithm	Cost efficiency	Demerits- Collection of waste from various Bins (organic, plastic, paper, glass, metal)		
Capacit ated location of collecti on cites	Heuristic approach	QOS(Quali ty of service)	Future work- Avoiding overflow of dust bins		

Table: Comparisons of different Smart waste management methods

# 3. PROPOSED MODELLING

Fig. 1 depicts the proposed system. The prototype consists of an Arduino (Uno) board, a GSM module, a servo motor, a gas sensor, a LED and an ultrasonic sensor interfaced. The system continuously monitors the level of the can and the level of decomposition of that trash inside. On either the level or the decomposition has reached its predefined limit, the trashcan will be locked and a message will be sent to inform the authority so that the trashcan collected. The servo can be unlocked by the authorized personnel by resetting the system or by serially communicating with the microcontroller.

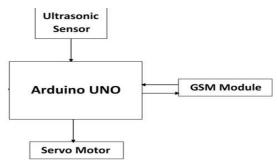


Fig. 1 Schematic Representation of the proposed system

## 4. HARDWARE DESCRIPTION

# A.Arduino Uno

Arduino is an open supply computer hardware and software program corporation, undertaking, and user network that designs single board microcontroller and microcontroller kits for building virtual gadgets and interactive items that could feel and control objects inside the physical global.

Arduino/Genuino uno as shown in the fig. 1 is a microcontroller board primarily based at the atmega328p. it has 6 analog inputs, 14 virtual enter/output pins (of which 6 can be used as pwm outputs), a usb connection, a electricity jack, a sixteen mhz quartz crystal, a reset button and an icsp header. it consists of everything you want to assist a microcontroller, all you want to do is strength it the usage of an ac-to-dc battery adapter or connect it with a non-public laptop with the usb cable to get it started out.



Fig. 2 Arduino UNO Board

#### **B.** Ultrasonic sensor

An ultrasonic sensor is a device that may measure the space to an item with the aid of the use of sound waves. it measures distance by means of sending out a valid wave at a specific frequency and listening for that sound wave to get better. by means of recording the elapsed time among the sound wave being generated and the sound wave bouncing returned, it's miles possible to calculate the distance between the sonar sensor and the item.

Fig. 2 is the hc -sr04 ultrasonic ranging sensor. this economically sensor gives non-touch dimension functionality from 2 centimetres to four hundred centimetres with a ranging accuracy that could without difficulty attain as much as 3mm. every hc-sr04 module includes a receiver, an ultrasonic transmitter, and a manipulate circuit. there are most effective four pins that you need to fear approximately at the hc-sr04: trig (cause), VCC (strength), GND (ground) and echo (get hold of).



Fig. 3 Ultrasonic Sensor HC – SR04

## C. Servo motor

A servomotor is a rotary actuator or linear actuator that lets in for particular manipulate of angular or linear role, velocity and acceleration. it consists of a suitable motor coupled to a sensor for position comments. it also calls for a relatively sophisticated controller, often a devoted module designed mainly for use with servomotors.



Fig. 5 Servo Motor SG90

Small and light-weight together with high output energy. servo can rotate about ninety ranges in each course [a total of 180 degrees], and works simply how the usual types do however is smaller. we will utilize any servo hardware, code, or library to govern the servos. this module is notable for the novices who want to make things pass with out constructing a motor controller from scratch with a feedback & a gear field, especially as it will suit in tiny places. it comes with hardware and a 3 horns (arms).

# D. GSM Module

GSM (global system for mobile communications), is a popular developed through the ecu telecommunications standards institute (etsi).a GSM module or a GPRS module is a chip or circuit in an effort to be used to set up communique between a cell tool or a computing gadget and a GSM or GPRS system.

Sim 900a module confirmed in fig. four is used on this paintings to speak the statistics to the person. the board itself consists of pins /provisions to attach mic and speaker. those styles of provisions range with one of a kind modules.



Fig. 6 SIM900A GSM Module

# E. Global Positioning System (GPS)

GLOBAL POSITIONING SYSTEM (GPS), at first naystar GPS, is a space-based totally radionavigation device owned by way of the us authorities and operated with the aid of the usa air pressure. it's miles a global navigation satellite tv for pc system that gives geolocation and time records to a GPS receiver anywhere on or close to the earth where there may be an unobstructed line of sight to four or extra GPS satellites.





The GPS does no longer require the consumer to transmit any facts, and it operates independently of any telephonic or net reception, though these technologies can enhance the usefulness of the GPS positioning information. the GPS affords vital positioning abilities to military, civil, and business users around the world. America authorities created the machine, continues it, and makes it freely accessible to each person with a GPS receiver.

# A.Units

- Used Km/h in order to determine the speed of the vehicle to collect the garbage.
- Used KB/s to track the speed of the internet in your device in order to determine geo-location of the smart bin.
- Used m/s to track the time taken for the sound in air to travel back to the sensor's receiver

# **B.** Equations

A Ultrasonic sensor is a gadget that can calculate the separation to an object by utilizing sound waves. It calculate the separation by sending a sound wave at a particular recurrence and tuning for that sound wave to bounce back. By recording the passed time between the sound wave being produced and the sound wave bouncing back, it is conceivable to figure the separation between the sonar sensor and the object.

$$distance = \frac{speed \ of \ sound \ \times time \ taken}{2}$$

Since it is found that sound goes through air at around 344 m/s (1129 ft/s), you can set aside the ideal opportunity for the sound wave to return and increase it by 344 meters (or 1129 feet) to locate the aggregate round-trip separation of the sound wave. Round-trip implies that the sound wave voyaged 2 times the separation to the protest before it was recognized by the sensor; it incorporates the 'excursion' from the sonar sensor to the question AND the 'trip' from the object the Ultrasonic sensor (after the sound wave bounced back). To discover the separation to the object, basically partition the round-trip into half.

# 5. RESULT AND DISCUSSION

# A. Shortest Path Algorithm

Below is a pseudo-code for solving shortest path problems. We used Dijkstra's Algorithm. Examing each line carefully. Understanding what is done in each step is very important!

 $\ensuremath{\textit{//}}\xspace$  Let v1 be the origin vertex,

// and initialize W and ShortDist[u] as

 $W := \{v1\}$ 

# Journal of Network Communications and Emerging Technologies (JNCET) Volume 8, Issue 4, April (2018)

ShortDist[v1] :=0			
FOR each u in V - {v1}			
ShortDist[u] := $T[v1,u]$			
// Now repeatedly enlarge W			
// until W includes all verticies in V			
WHILE W <> V			
// Find the vertex w in V - W at the minimum distance			
// from v1			
MinDist := INFINITE			
FOR each v in V - W			
IF ShortDist[v] < MinDist			
MinDist = ShortDist[v]			
$\mathbf{w} := \mathbf{v}$			
END {if}			
END {for}			
$W := W U \{w\}$ // Add w to W			
// Update the shortest distance to vertices in V - W			
FOR each u in V - W			
ShortDist[u] := Min(ShorDist[u],ShortDist[w] + T[w,u])			
END {while}			

Remember this is one type of algorithm to solve shortest path problems. There are also other algorithms to solve these problems.

# B. Depth First Search Algorithm

The pseudocode for DFS is shown below. In the init() function, notice that we run the DFS function on every node. This is because the graph might have two different disconnected parts so to make sure that we cover every vertex, we can also run the DFS algorithm on every node.

DFS(G, u)	
u.visited = true	
for each $v \in G.Adj[u]$	
if v.visited == false	
DFS(G,v)	
init() {	
For each $u \in G$	
u.visited = false	
For each $u \in G$	
DFS(G, u)	
}	

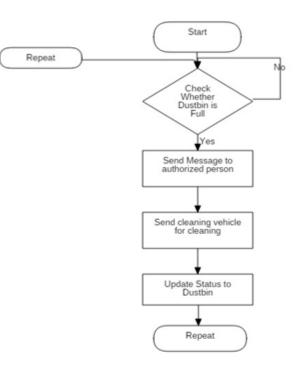


Fig. 7 Work Flow Diagram





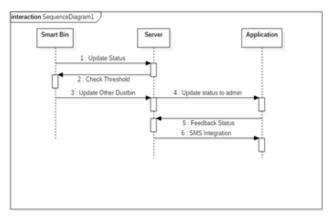


Fig. 9 Sequence Diagram

#### 6. CONCLUSION

Observing the completion of canisters using sensors, it is conceivable to accomplish a more productive framework than the current existing. Our concept of "Smart waste Management System", fundamentally focuses on Checking the waste administration, giving a keen innovation to squander framework, maintaining a strategic distance from human intercession, lessening human time and exertion and which brings about sound and waste ridden condition. The proposed thought can be actualized for brilliant urban communities where the inhabitants would be sufficiently occupied with their tumultuous timetable and wouldn't have enough time for overseeing waste. The containers can be actualized in a city if wanted where there would be an extensive receptacle that can have the ability to aggregate the misuse of strong sort for a solitary condo. The cost could be disseminated among the less expensive occupants prompting administration arrangement.

#### REFERENCES

- Theodoros Vasileios Anagnostopoulos and Arkady Zaslavsky, Alexey Medvedev, Sergei Khoruzhniov, "Top-k Query based dynamic scheduling for IOT-enabled smart city waste collection." International conference on mobile data management (ICMDM)(2015):50-55.
- [2] Theodoros Vasileios Anagnostopoulos and Arkady Zaslavsky, Alexey Medvedev, "Robust waste collection exploiting cost efficiency of IOT potentiality in smart cities." International conference on recent advances in internet of things (ICRIOT)(2015):7-9.
- [3] Ala Al-Fuqaha, Mohsen Guizani, Mehdi Mohammadi, Mohammad Aledhari, Moussa Ayyash, "Internet of Things: A survey on enabling technologies, Protocols and applications."IEEE communications surveys and tutorials.1553-877x © (2015).
- [4] Parkash, Prabu. v, "IOT based waste management for smart city."International journal of innovative research in computer and communication engineering (IJIRCCE)(2015):vol.4 ,issue 2.
- [5] Shubham Thakker, R. Narayanamoorthi, "Smart and wireless waste management." International conference on Innovations in information embedded and communication systems (ICIIECS) (2015).
- [6] Vikrant Bhor, Pankaj Morajkar, Amol Deshpandey, "Smart garbage management system." International conference of engineering research and technology (IJERT), vol. 4, Issue 03, March-2015.

# Authors



#### Saurav Chaurasia

Under graduated Student ,Computer Science and Ramapuram chennai(TN)

#### Avinash Singh

Under graduated Student ,Computer Science and Ramapuram Chennai(TN)



Abhijit Kumar Sanu

Under graduated Student,Computer Science and Ramapuram Chennai(TN)

#### Vishal Agrawal

Under graduated Student,Computer Science and Ramapuram Chennai(TN)